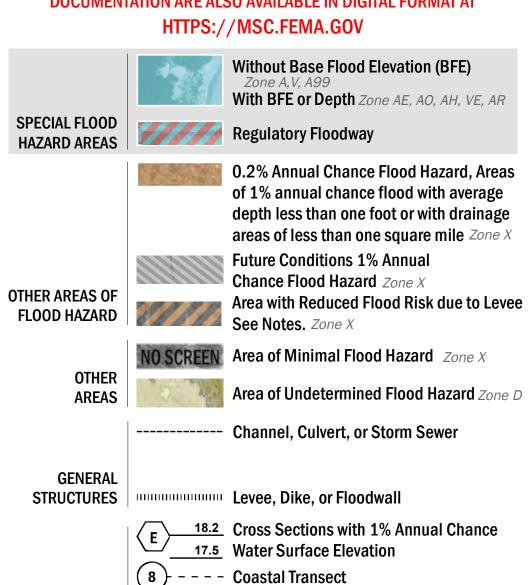


### FLOOD HAZARD INFORMATION

SEE FIS REPORT FOR DETAILED LEGEND AND INDEX MAP FOR FIRM PANEL LAYOUT THE INFORMATION DEPICTED ON THIS MAP AND SUPPORTING DOCUMENTATION ARE ALSO AVAILABLE IN DIGITAL FORMAT AT



————— Coastal Transect Baseline

—- Profile Baseline

**Hydrographic Feature** 

**Jurisdiction Boundary** 

**Base Flood Elevation Line (BFE)** 

Limit of Study

OTHER

**FEATURES** 

# **NOTES TO USERS**

For information and questions about this Flood Insurance Rate Map (FIRM), available products associated with this FIRM, including historic versions, the current map date for each FIRM panel, how to order products, or the National Flood Insurance Program (NFIP) in general, please call the FEMA Map Information eXchange at 1-877-FEMA-MAP (1-877-336-2627) or visit the FEMA Flood Map Service Center website at https://msc.fema.gov. Available products may include previously issued Letters of Map Change, a Flood Insurance Study Report, and/or digital versions of this map. Many of these products can be ordered or obtained directly from the website.

Communities annexing land on adjacent FIRM panels must obtain a current copy of the adjacent panel as well as the current FIRM Index. These may be ordered directly from the Flood Map Service Center at the number listed

For community and countywide map dates refer to the Flood Insurance Study Report for this jurisdiction. To determine if flood insurance is available in this community, contact your Insurance agent or call the National Flood Insurance Program at 1-800-638-6620.

Base map information shown on this FIRM was provided in digital format by the DeKalb County Revenue Commission. This information was photogrammetrically compiled at a scale of 1" = 100', 1" = 200', or 1" = 400' from aerial photography dated 2011.

In cooperation with the Federal Emergency Management Agency (FEMA) and local

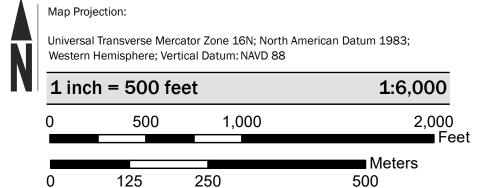
communities in Alabama, this Flood Insurance Rate Map (FIRM) was developed by the Alabama Office of Water Resources in a digital statewide format to assist communities in

their efforts to minimize the loss of property and life through effectively managing development in flood-prone areas. The State of Alabama has implemented a long term approach to floodplain management to reduce the impacts of flooding. This is demonstrated by the State's commitment to mapping floodplain areas at the local level. As part of this effort, The Alabama Office of Water Resources is working closely with

Please visit www.adeca.alabama.gov/floods for more information.

FEMA as a Cooperating Technical Partner to produce and maintain this digital FIRM.

## **SCALE**



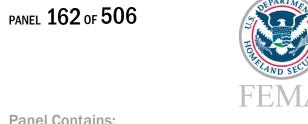
#### 125 **PANEL LOCATOR**

	0152*	0156	0157			
DEKALB COUNTY  0153	0154	0158	0159			
	0162	0166	0167			
0165						
		0	170			
0276	0277	0285				
* PANEL NOT PRINTED						

#### NATIONAL FLOOD INSURANCE PROGRAM FLOOD INSURANCE RATE MAP

**DEKALB COUNTY, ALABAMA** and Incorporated Areas

National Flood Insurance Program



Panel Contains:				
	COMMUNITY	NUMBER	PANEL	SUFFIX
	DEKALB COUNTY	010320	0162	F
	RAINSVILLE, CITY OF	010368	0162	F
	SYLVANIA, TOWN OF	010364	0162	F

**PRELIMINARY** 9/7/2020

> **VERSION NUMBER** 2.4.3.5 **MAP NUMBER** 01049C0162F

> > **MAP REVISED**

