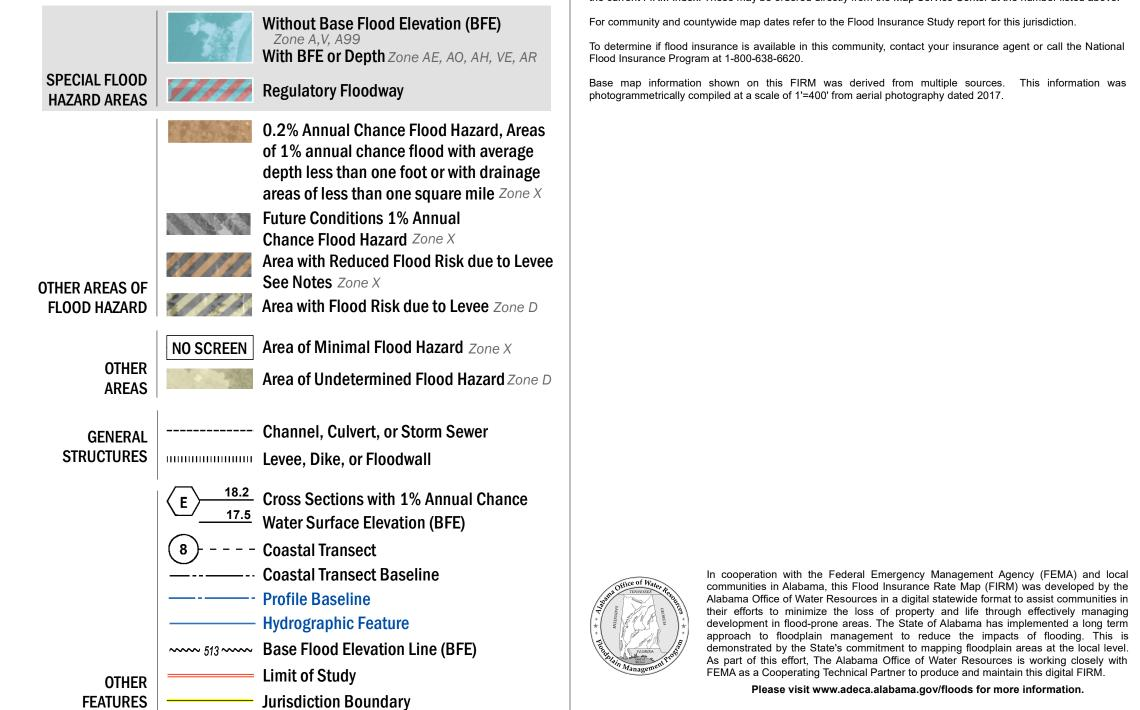
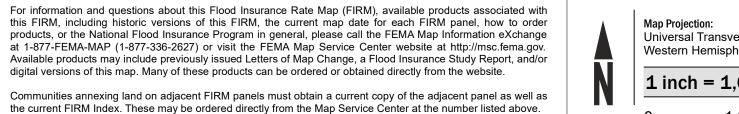


FLOOD HAZARD INFORMATION

SEE FIS REPORT FOR DETAILED LEGEND AND INDEX MAP FOR FIRM PANEL LAYOUT THE INFORMATION DEPICTED ON THIS MAP AND SUPPORTING DOCUMENTATION ARE ALSO AVAILABLE IN DIGITAL FORMAT AT HTTPS://MSC.FEMA.GOV





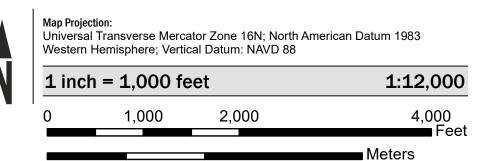
For community and countywide map dates refer to the Flood Insurance Study report for this jurisdiction.

NOTES TO USERS

To determine if flood insurance is available in this community, contact your insurance agent or call the National

Base map information shown on this FIRM was derived from multiple sources. This information was photogrammetrically compiled at a scale of 1'=400' from aerial photography dated 2017.

SCALE




1,000

500

PANEL LOCATOR

0

250



NATIONAL FLOOD INSURANCE PROGRAM FLOOD INSURANCE RATE MAP National Flood Insurance Program COOSA COUNTY, ALABAMA and Incorporated Areas PANEL 30 of 375**Panel Contains:** COMMUNITY COOSA COUNTY



D

NUMBER PANEL SUFFIX 010052 0030

PRELIMINARY 5/8/2020

VERSION NUMBER 2.4.3.5

MAP NUMBER 01037C0030D

MAP REVISED