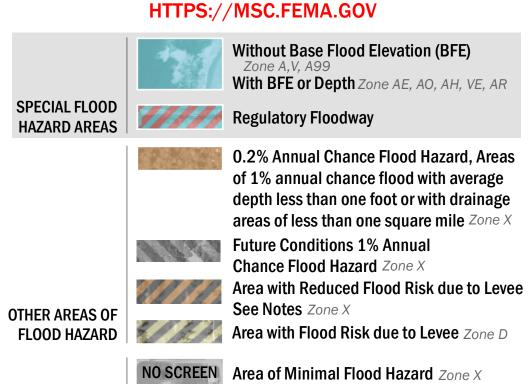


FLOOD HAZARD INFORMATION

SEE FIS REPORT FOR DETAILED LEGEND AND INDEX MAP FOR FIRM PANEL LAYOUT THE INFORMATION DEPICTED ON THIS MAP AND SUPPORTING **DOCUMENTATION ARE ALSO AVAILABLE IN DIGITAL FORMAT AT**



----- Channel, Culvert, or Storm Sewer **GENERAL** STRUCTURES Levee, Dike, or Floodwall 18.2 Cross Sections with 1% Annual Chance
17.5 Water Surface Elevation (BFE) --- Coastal Transect —--- Coastal Transect Baseline Profile Baseline **Hydrographic Feature**

Base Flood Elevation Line (BFE)

Jurisdiction Boundary

Limit of Study

Area of Undetermined Flood Hazard *Zone D*

OTHER

AREAS

OTHER

FEATURES

directly from the website.

Flood Insurance Program at 1-800-638-6620.

In cooperation with the Federal Emergency Management Agency (FEMA) and local communities in Alabama, this Flood Insurance Rate Map (FIRM) was developed by the Alabama Office of Water Resources in a digital statewide format to assist communities in their efforts to minimize the loss of property and life through effectively managing development in flood-prone areas. The State of Alabama has implemented a long term approach to floodplain management to reduce the impacts of flooding. This is demonstrated by the State's commitment to mapping floodplain areas at the local level. As part of this effort, The Alabama Office of Water Resources is working closely with FEMA as a Cooperating Technical Partner to produce and maintain this digital FIRM. Please visit www.adeca.alabama.gov/floods for more information.

For information and questions about this Flood Insurance Rate Map (FIRM), available products associated with

this FIRM, including historic versions, the current map date for each FIRM panel, how to order products, or the

National Flood Insurance Program (NFIP) in general, please call the FEMA Mapping and Insurance eXchange at 1-877-FEMA-MAP (1-877-336-2627) or visit the FEMA Flood Map Service Center website at https://msc.fema.gov. Available products may include previously issued Letters of Map Change, a Flood Insurance Stema.gov. and/or digital versions of this map. Many of these products can be ordered or obtained

Communities annexing land on adjacent FIRM panels must obtain a current copy of the adjacent panel as well as


the current FIRM Index. These may be ordered directly from the Map Service Center at the number listed above.

To determine if flood insurance is available in this community, contact your insurance agent or call the National

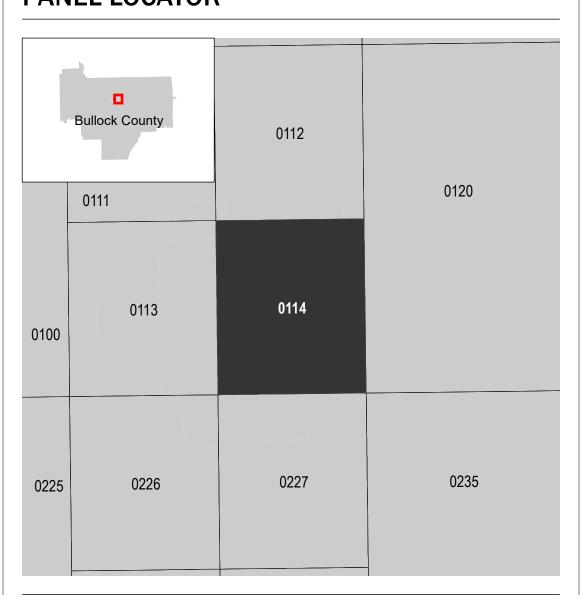
Base map information shown on this FIRM was derived from multiple sources. This information was

For community and countywide map dates refer to the Flood Insurance Study report for this jurisdiction.

photogrammetrically compiled at a scale of 1"=200' from aerial photography dated 2016.



PANEL LOCATOR



NATIONAL FLOOD INSURANCE PROGRAM National Flood Insurance Program FLOOD INSURANCE RATE MAP **BULLOCK COUNTY, ALABAMA**

and Incorporated Areas

PANEL 114 OF 400

FEMA



NUMBER 010231 010016

0114 0114

PANEL

REVISED PRELIMINARY 7/12/2022

> **VERSION NUMBER** 2.6.4.5 **MAP NUMBER** 01011C0114D **MAP REVISED**